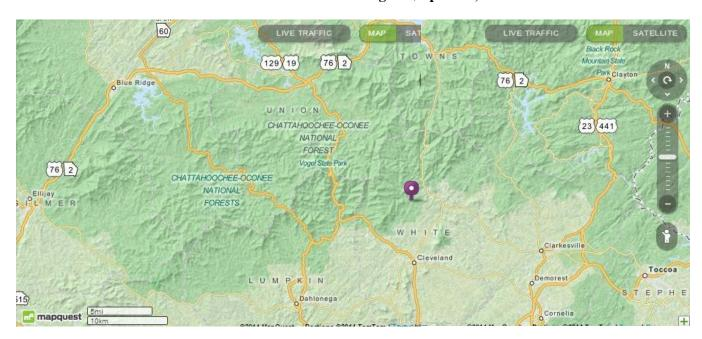
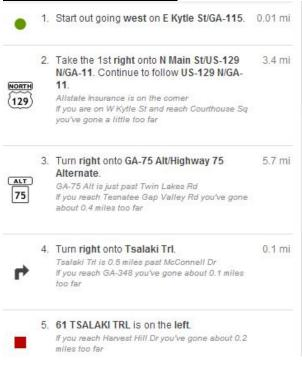
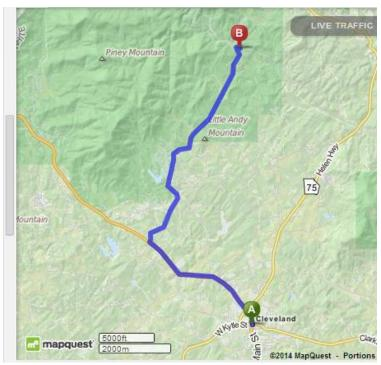
Smithgall Woods Visitor Center, 61 Tsalaki Trail, Helen, GA 30545. Phone 706-878-4736 Parking fee \$5 per car, free for volunteers.

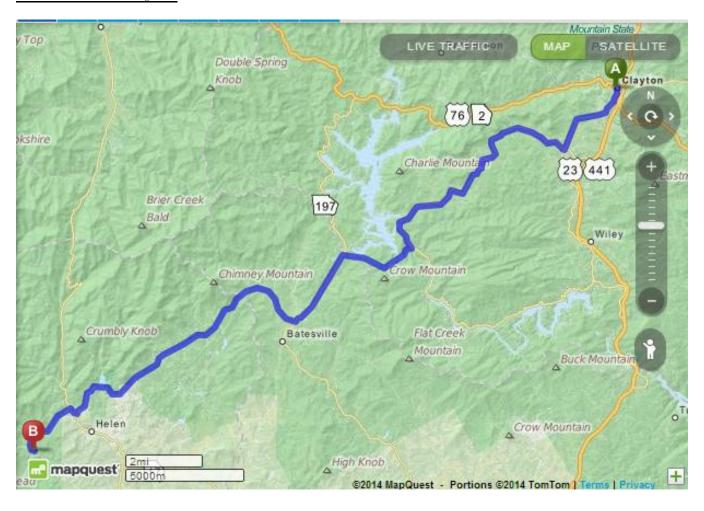


Directions From Cleveland:

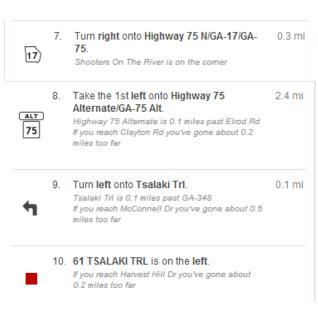




Directions From Clayton:



| • | 1. | Start out going south on S Main St toward Roane Aly. | 0.9 mi |
|-----|----|--|---------|
| 5 | 2. | Turn slight left onto Old 441 S. | 2.4 mi |
| Þ | 3. | Turn right onto Bridge Creek Rd. Bridge Creek Rd is just past Thomas St United States Postal Service is on the corner If you are on Blair St and reach Taylor St you've gone a little too far | 9.7 mi |
| Þ | 4. | Turn right onto Burton Dam Rd. | 2.9 mi |
| 197 | 5. | Turn left onto Highway 197 N/GA-197. | 3.1 mi |
| 356 | 6. | Turn right onto Highway 356/GA-356. Highway 356 is 0.1 miles past Goshen Creek Rd If you reach Meadowview Rdg you've gone about 0.1 miles too far | 10.8 mi |



Directions From Dahlonega: 25.38 miles, 35 minutes

